

African Union Border Porgramme

Roman Meyer

GIZ support to the African Union Border Programme roman.meyer@giz.de

Presentation overview



- 1. AUBP overview
- 2. Delimitation & demarcation
- 3. GIS & RS
- 4. Summary



poorly demarcated borders are a potential source of conflict.

- or -

demarcating African borders bears great potential for peace and stability on the African continent.

International borders are the zero level layer for administrative entities

AUBP - overview



1440 – 1884 1884/5:	European trade posts along the African coast Berlin conference
1964	Cairo Declaration – intangibility of borders
2002	Heads of State decision to demarcate borders
2007	set up of AUBP unit at AU
2008	start of German Support
2022	extended deadline

AUBP - overview



AUBP	Delimitation & Demarcation	Cross-Border Cooperation	Capacity Development
AUBP unit, PSD, AU	Border treaty collection	AU convention on CBC	Guidebooks
RECs		OSBP Trade facilitation Reg. integration	
AU Member States	Re-affirmation of borders		GIS / GNSS trainings
Local level		Local initiatives Education Health	

Promotion of border governance, NOT border surveillance

AUBP - overview



Statistics

55 Member States of the AU

80'000km 108 terrestrial borders

55'000km dry-land

22'000km rivers

3'000km lakes

43% geometrical: straight / equidistant lines, arcs

33% rivers and lakes

13% watershed lines

11% other (Foucher, 1991)

only 35% of African borders are sufficiently demarcated



Best case scenario

- 1. Joint decision by country A + country B to demarcate their border
- 2. (opt.) joint request for support to AUBP
- 3. Setting up of a joint boundary commission
- 4. Tracking of existing treaties and other legal documents
- 5. Analysis and evaluation of treaties, new supersedes old
- 6. Delimitation: agreeing on the boundary line
- 7. (opt.) delimitation treaty
- 8. Demarcation on the ground, surveying, (opt.) mapping
- 9. Demarcation treaty





joint analysis of existing documents



Nos.	Positions on the Ground.	Reckoned from the preceding Beacon.	
		Bearing.	Distance
· 13 8	In the bush 200 metres east of the Iwoye (Youoye)-Jabata road opposite a point situated about 2,000 metres north of the cross-	Degrees. 348	Metres. 3,700
139	ing of the River Onikpako. In the bush 200 metres east of the crossing of the Iwoye (Youoye)-Jabata road over the	Inne (e)	1,800

colonial treaty



PARTITION OF AFRICA

1885 - 1914

Colonial Powers

British

French

German

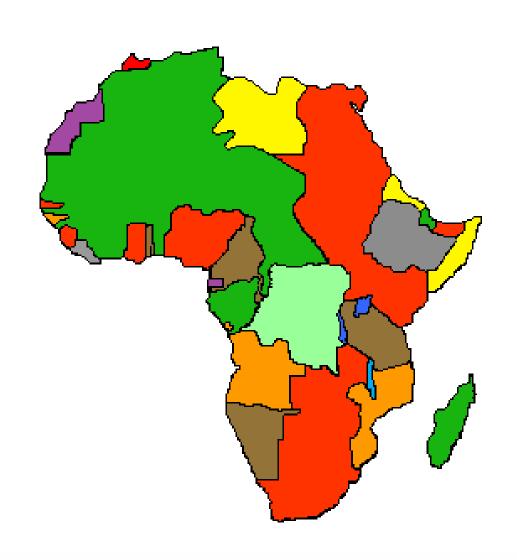
Portuguese .

Italian

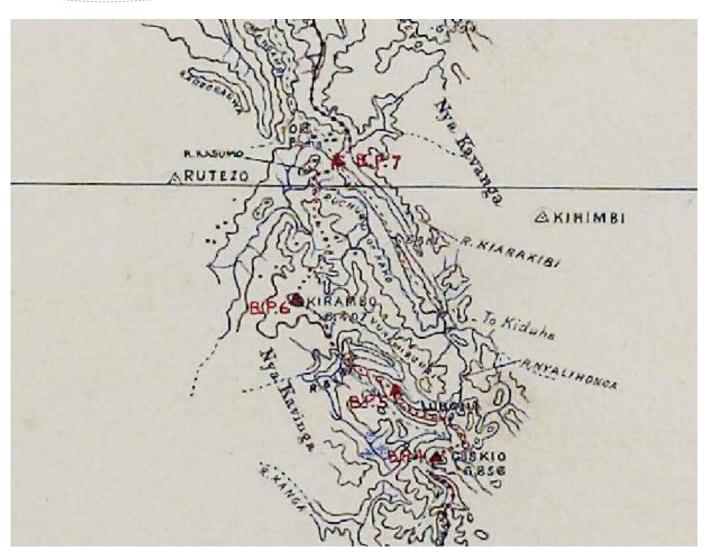
Belgian

Spanish

Independent







map dated 1911, 1:200'000

















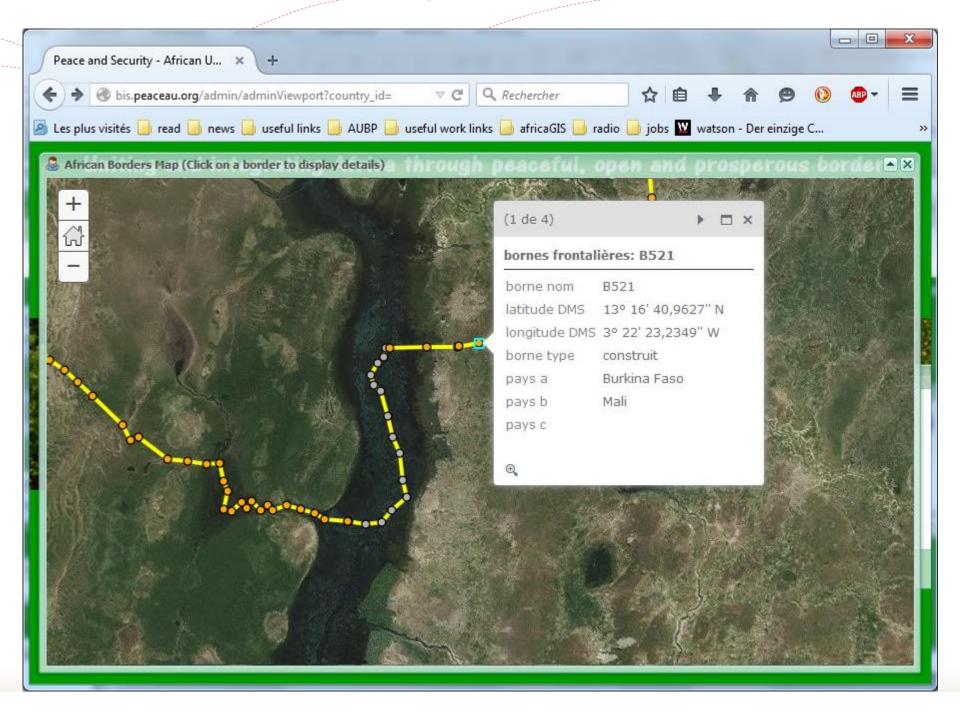






GIS & RS

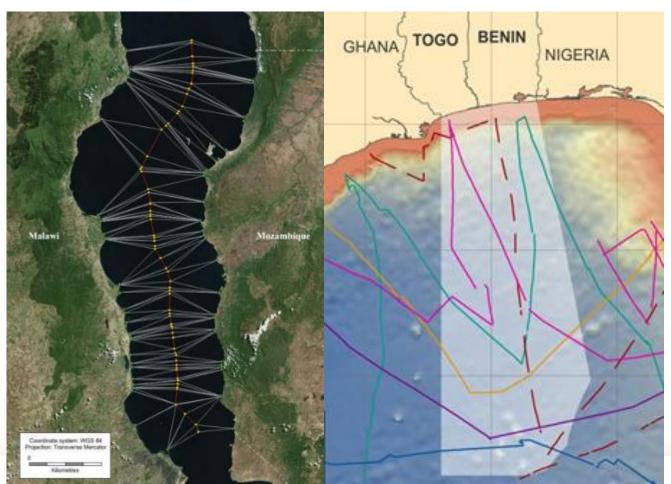
- AU Border Information System
- interpretation of old treaties:
 - understanding of accuracy
 - understanding of map-making "in the old days"
 - Understanding of coordinate systems
- borders are defined by their neighbors, not by old treaties
- software for lake & maritime boundary delimitation
- need for creativity, think outside the box!
 - Thalweg = fastest flow
 - moving rivers = moving boundaries
 - land exchange
 - joint sovereignty
- watershed determination: need for lidar survey
- creation of topographic border maps -> what for?
- GNSS measurements of border beacons





Specialised GIS software for

- the delimitation of median lines (geodesic 2D)
- the claim of maritime zones (geodesic 3D)



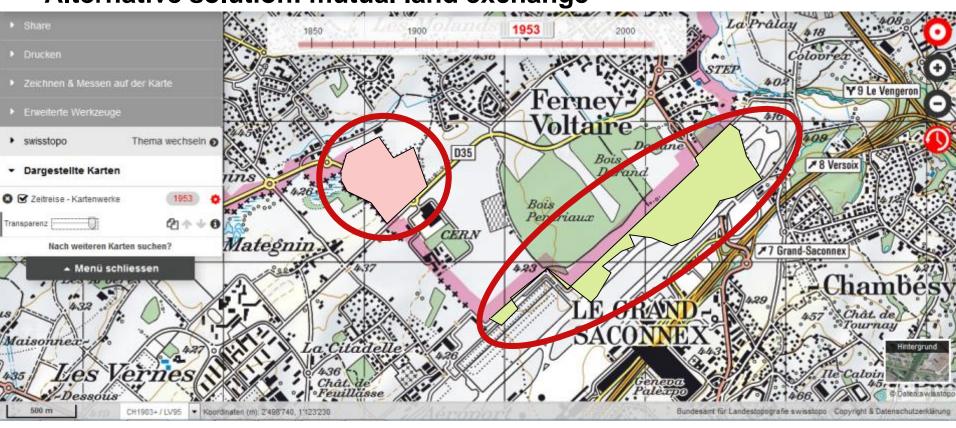


Destruction of buildings along the border zone

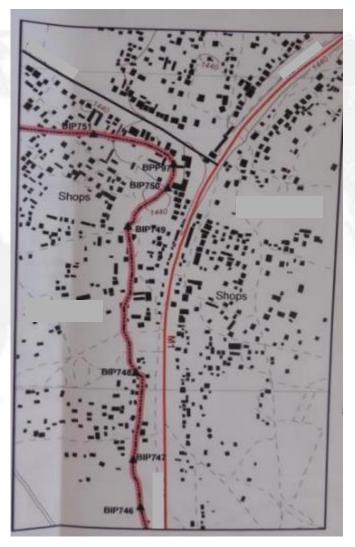




Alternative solution: mutual land exchange

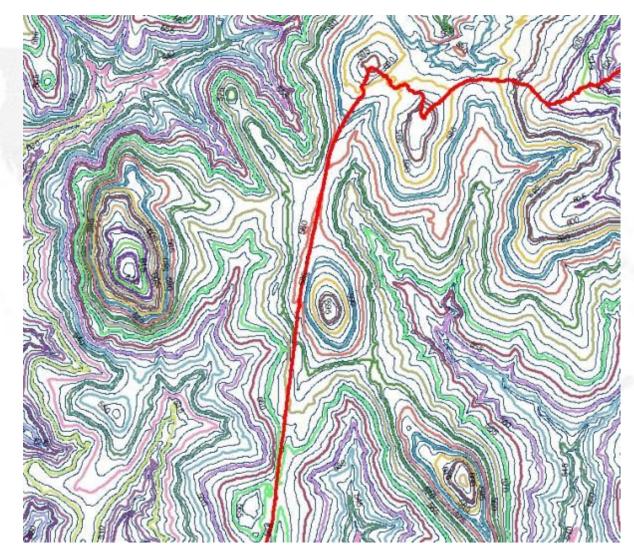






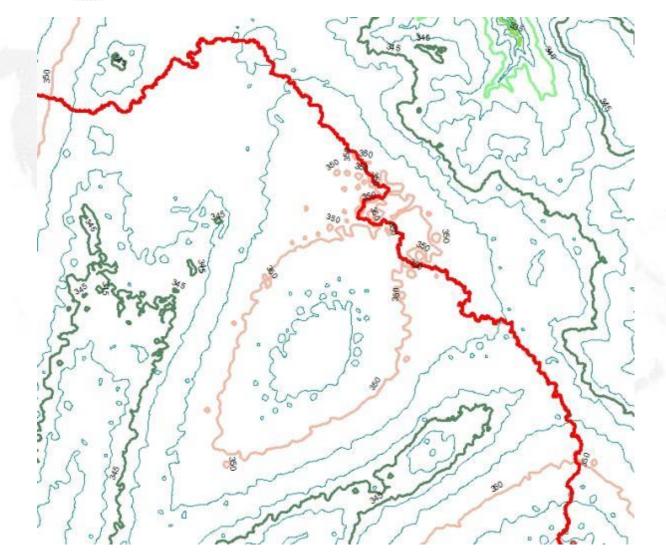
man made object (road) acts as a drainage





man made object (road) acts as a drainage





extremely flat area – position of watershed indeterminable

Summary of achievements



- borders are no longer a taboo topic
- opportunities of borders are increasingly exploited, barriers > bridges
- AU Convention on Cross-Border Cooperation (Niamey Convention) signed by 14, ratified by 5 Member States
- 7 practical handbooks, downloadable for free http://bis.peaceau.org
- more than 3000km of borders demarcated

Success factors

- support from the highest political levels
- peer learning between African nations
- some "easy" borders allow to get experience
- support from third parties

GIS & RS

- technology is the easy part of boundary reaffirmation
- technicians can de-politicise border negotiations





thanks for your attention